# **RESOLUTION NO. 2009-26**

# A RESOLUTION OF THE CITY COUNCIL OF THE CITY OF ELK GROVE APPROVING PARCEL MAP NO. 06-1004 EAST ELK GROVE INDUSTRIAL PARK

**WHEREAS**, the City approved a Tentative Parcel Map on September 6, 2007 for East Elk Grove Industrial Park; and

**WHEREAS**, Village Investors, LLC, a California Limited Liability Company, have submitted to the City for approval a proposed Parcel Map consistent with the previously approved Tentative Parcel Map; and

**WHEREAS**, staff has reviewed the proposed Parcel Map and finds it to be technically correct and that all applicable conditions of approval have been satisfied.

**NOW, THEREFORE, BE IT RESOLVED** by the City Council of the City of Elk Grove that the location and configuration of the parcels to be created by Parcel Map No. 06-1004, East Elk Grove Industrial Park substantially comply with the previously approved Tentative Parcel Map.

**BE IT FURTHER RESOLVED AND ORDERED** that the City Council of the City of Elk Grove, pursuant to Government Code Section 66458, hereby approves Parcel Map No. 06-1004 East Elk Grove Industrial Park, a copy of which is attached hereto and incorporated herein; submitted at the Elk Grove City Council meeting in connection with the owners Village Investors, LLC.

**PASSED AND ADOPTED** by the City Council of the City of Elk Grove on this 11<sup>th</sup> day of February 2009.

PATRICK HUMÉ, MAYOR of the CITY OF ELK GROVE

ATTEST:

SUSAN J. BLACKSTON, CITY CLERK

APPROVED AS TO FORM:

SUSAN COCHRAN, CITY ATTORNEY

## OWNER'S STATEMENT:

WE, THE UNDERSIGNED HEREBY CONSENT TO THE PREPARATION AND RECORDATION OF THIS FINAL PARCEL MAP OF "EAST ELK GROVE INDUSTRIAL PARK" AND OFFER FOR DEDICATION AND DO HEREBY DEDICATE FOR SPECIFIC PURPOSES THE FOLLOWING:

1.) EASEMENTS FOR PLANTING AND MAINTAINING TREES, INSTALLATION AND MAINTENANCE OF ELECTROLIERS, TRAFFIC CONTROL DEVICES, WATER, GAS PIPES, AND FOR UNDERGROUND WIRES AND CONDUITS FOR ELECTRICAL, TELEPHONE AND TELEVISION ESTRUCES, TOGETHER WITH ANY AND ALL APPURTENANCES PERTAINING THERETO, ON, OVER, UNDER AND ACROSS THAT STRIP OF LAND 12.5 FEET IN WIDTH LYING CONTIGUOUS TO WEBB STREET AS SHOWN HEREON AND DESIGNATED "PUBLIC UTLITY EASEMENT" (P.I.E.).

2.) A RICHT-OF-WAY AND DRAINAGE EASEMENT FOR THE PURPOSE OF DIGGING, CONSTRUCTING, RECONSTRUCTING, REPAIRING AND FOREVER MAINTAINING THEREON A DRAINAGE DITCH OR PIPELINE FOR DRAINAGE PURPOSES, TOGETHER WITH THE APURENAUT STRUCTURES THEREOF OVER THAT CERTAIN REAL PROPERTY, 15 FEET IN WORTH, LYING CONTIGUOUS TO THE SOUTHERELY BOUNDARY UNE AS SHOWN HEREON AND DESIGNATED TO. FOR TWO FUELD CRANNAGE FASEHETT.

3.) A RIGHT-OF-WAY FOR INSTALLATION AND MAINTENANCE OF WATER, GAS, SEWER AND DRAINAGE FACILITIES AND FOR UNDERGROUND WIRES AND CONDULTS FOR ELECTRICAL, TELEPHONE AND TELEVISION SERVICES, TOGETHER WITH ANY NO ALL APPLICTEMENCES PERTINNING THERETO ON, OVER, UNDER AND ACROSS PARCEL 7, AS SHOWN HEREON AND DESIGNATED PUBLIC UTILITIES ESSEMENTS (P.I.E.)

4.) A RIGHT-OF-WAY AND EASEMENT FOR EMERGENCY ACCESS PURPOSES, TOGETHER WITH ANY AND ALL APPURTEMACES PERTAINING THERETO ON, OVER AND ACROSS PARCEL 7 AS SHOWN HEREON AND DESIGNATE D'EMERGENCY VENCLE ACCESS EASEMENT (EV.A.E.)

PARCEL 7 FOR COMMON AREA, RECIPROCAL ACCESS FOR ALL PARCELS HEREON, FUBLIC UTILITIES AND LANDSCAPE EXSEMENTS IS TO BE GRANTED TO THE EAST ELK GROVE INDUSTRIAL PARK BUSINESS ASSOCIATION BY SEPARATE DOCUMENT.

VILLAGE INVESTORS, LLC, A CALIFORNIA LIMITED LIABILITY COMPANY

BY: B	RUCE	COOPER
-------	------	--------

BY:

#### NOTARY'S ACKNOWLEDGEMENT:

STATE OF CALIFORNIA	}_
COUNTY OF	)

ON \_\_\_\_\_ BEFORE ME, \_\_\_\_\_

PERSONALLY APPEARED WHO PROVED TO ME ON THE BASIS OF SATISFACTORY EVIDENCE TO BE THE PERSON(S) WHOSE NAME(S) IS/ARE SUBSCRIBED TO THE WITHIN INSTRUMENT AND ACKNOWLEDGED TO ME THAT HE/SHE/THEY EXECUTED THE SAME IN HIS/HER/THER AUTHORIZED CAPACITY(ES), AND THAT BY HIS/HER/THEIR SIGNATURE(S) ON THE INSTRUMENT THE PERSON(S), OR THE ENTITY UPON BEALF OF WHICH THE PERSON(S) ACTED, DECUTED THE INSTRUMENT.

I CERTIFY UNDER PENALTY OF PERJURY UNDER THE LAWS OF THE STATE OF CALIFORNIA THAT THE FOREGOING IS TRUE AND CORRECT.

WITNESS MY HAND AND OFFICIAL SEAL.

#### NOTARY'S ACKNOWLEDGEMENT:

STATE OF CALIFORNIA

).55 COUNTY OF \_\_\_\_\_\_)

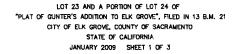
PERSON(3) ACTD, EXECUTE THE INSTRUMENT.

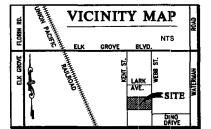
BEFORE ME, \_

I CERTIFY UNDER PENALTY OF PERJURY UNDER THE LAWS OF THE STATE OF CALIFORNIA THAT THE FOREGOING IS TRUE AND CORRECT.

WITNESS MY HAND AND OFFICIAL SEAL.

# EAST ELK GROVE INDUSTRIAL PARK





#### ENGINEER'S STATEMENT:

I HEREBY STATE I HAVE EXAMINED THIS FINAL MAP OF PARCEL MAP NO. 06-1004, "EAST ELK GROVE INDUSTRIAL PARK", AND FIND IT TO BE TECHNICALLY CORRECT.

JON CRAWFORD, R.C.E. 32935 EXPIRES: JUNE 30, 2010

DATE: \_\_\_\_

## ABANDONMENT NOTE:

Pursuant to section 88445 (j) of the subdivision map act the filing of this parcel map constitutes abandonment of that portion of webb street (a so foot road) as shown on the map of "gunter's addition to elk grove" filed in book 13 at page 21 of maps, records of sucramento county, not shown on this map.

#### TRUSTEE STATEMENT:

STEWART TITLE COMPANY, TRUSTEE UNDER DEED OF TRUST RECORDED NOVEMBER 29, 2007, IN BOOK 20071129, PAGE 970 OF OFRICAL RECORDS OF SACAMENTO COUNTY, STATE OF CALIFORNIA, HEREBY CONSENTS TO THE RECORDSINO OF THIS MAP.

91:	 	

PRINT NAME: \_\_\_\_\_

#### NOTARY'S ACKNOWLEDGEMENT:

STATE	OF	CALIFORNIA	

COUNTY OF \_\_\_\_\_\_)

32.

I CERTIFY UNDER **PENALTY OF PERJURY** UNDER THE LAWS OF THE STATE OF CALIFORNIA THAT THE FOREGOING IS TRUE AND CORRECT.

WITNESS MY HAND AND OFFICIAL SEAL

## SURVEYOR'S STATEMENT:

THIS MAP WAS PREPARED BY ME OR UNDER MY DIRECTION AND IS BASED UPON A FIELD SURVEY IN CONFORMANCE WITH THE REQUREMENTS OF THE "SUBDIVISION MAP ACT" AND LOCAL ORDINANCES AT THE REQUEST OF VILLAGE RW, INC., A CALIFORMIA CONFORMISTION, IN AUGUST 2007. I HEREBY STATE THAT THIS FINL PARCEL MAP SUBSTANTIALLY CONFORMS TO THE APPROVED OR CONDITIONALL APPROVED THAT STRINL, PARCEL MAP SUBSTANTIALLY CONFORMS TO THE APPROVED OR CONDITIONALL OCCUPY THE POSITIONS INDICATED AND MILL BE SET BY APRIL OF 2009 AND THE MONUMENTS ARE SUFFICIENT TO ENABLE THE SURVEY TO BE RETRACED, AND THE MONTES TO ALL CONTENT AND WILL BE ON FILE IN THE OFFICE OF THE DIRECTOR OF PUBLIC WORKS BY THE ABOVE DATE.

Torg,	+ lasto
TERRY L. CASTLE, LICENSE EXPIRES:	LS 4154

DATE: 12-10-08

١



## CITY ENGINEER'S STATEMENT:

I HEREBY STATE THAT I HAVE EXAMINED THIS FINAL MAP OF PARCEL MAP NO, 06-1004, "EAST ELK GROVE INDUSTRIAL, PARC" AND FIND THAT IT SUBSTANTIALLY COMPLEX WITH THE TENTATIVE MAP APPROVED BY THE CITY COUNCIL OF THE CITY OF ELK GROVE ON SEPTEMBER 06, 2007, AND ANY APPROVED ALTERATIONS THEREOF, THAT ALL APPLICABLE PROVISIONS OF THE SUBDIVISION MAP ACT AND LOCAL ORDINACES HAVE BEEN COMPLEXE WITH.

FRITZ BUCHMAN, R.C.E. 60418 CITY ENGINEER, CITY OF ELK GROVE REGISTRATION EXPIRES: 06-30-10 DATE:

# CITY CLERK'S STATEMENT:

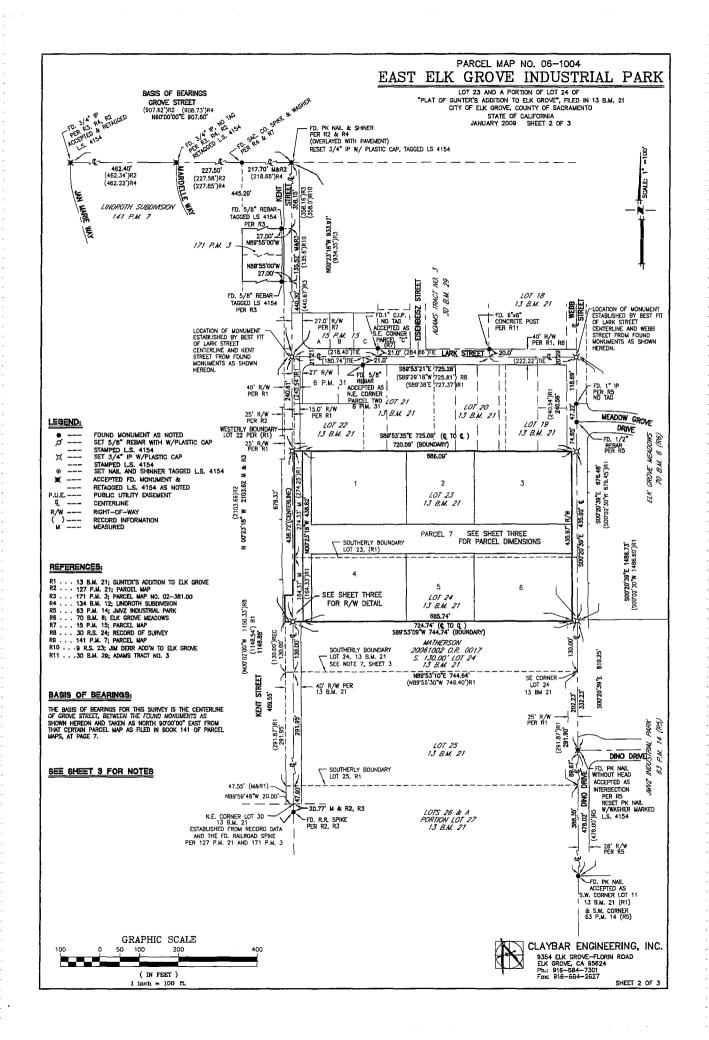
I, SUSAN J. BLACKTON, CITY CLEER OF THE CITY OF ELK GROVE, HEREBY STATE THE CITY CONCIL OF THE CITY OF ELK GROVE HAS APPROVED THIS MAP AND ACCEPTED, SUBJECT TO IMPROVEMENT, ON BENALF OF THE PUBLIC, ANY REAL, PROPERTY OFFERED FOR DEDICATION FOR PUBLIC USE IN CONFORMITY WITH THE TERM AND OFFER OF DEDICATION, ALL AS SHOWN ON THIS MAP, AND DD CONSENT TO THE ABANDONIENT OF THAT PORTION OF WEBS STREET, NOT SHOWN ON THIS MAP.

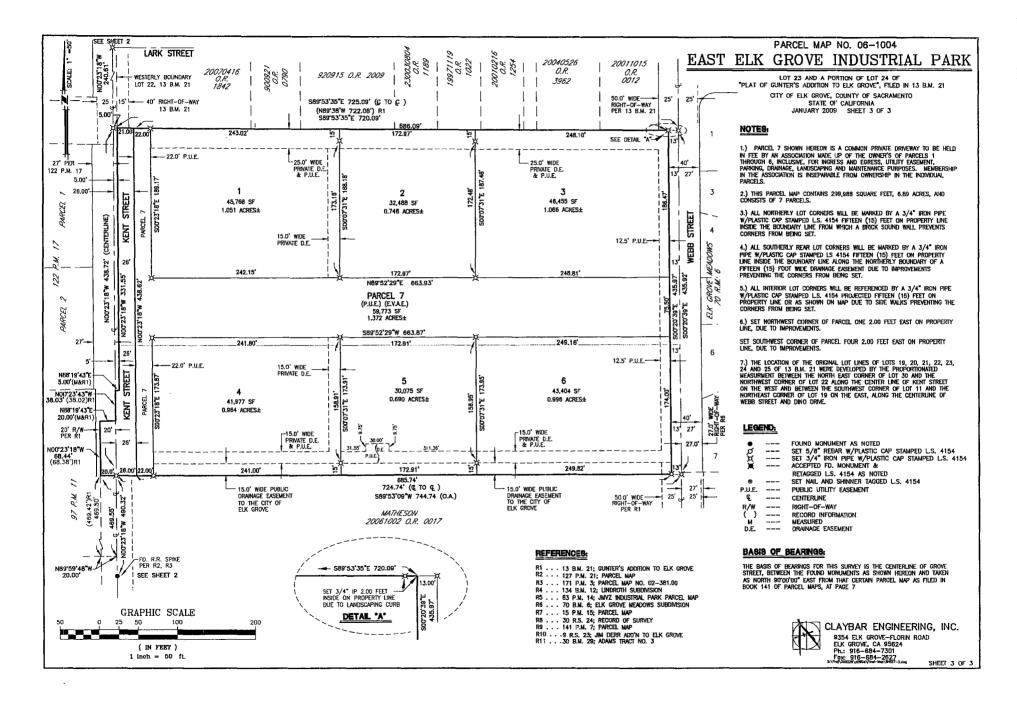
Susan J. Blackston City Clerk of the City Council City of Elk Grove, California

DATE:

COUNTY RECORDER'S STATEMENT:

FILED THIS DAY OF	, 2009, AT A.M./P.M.,	
IN BOOK	OF PARCEL MAPS, AT PAGE, AT THE	
REQUEST OF CLAYBAR ENGINEERIN	ig, inc Title to the land included in this	
PARCEL MAP BEING VESTED PER (	CERTIFICATE NO: , ON	
FILE IN THIS OFFICE.		
DOCUMENT NO	FEE	
	BY:	
COUNTY RECORDER	DEPUTY	
	CLAYEAR ENGINEERING, INC. 9354 ELK GROVE-FLORIN ROAD ELK GROVE, CA 95524 Ph.: 916-684-7301	Sheet 1 of 3





# CERTIFICATION ELK GROVE CITY COUNCIL RESOLUTION NO. 2009-26

STATE OF CALIFORNIA ) COUNTY OF SACRAMENTO ) ss CITY OF ELK GROVE )

*I*, Susan J. Blackston, City Clerk of the City of Elk Grove, California, do hereby certify that the foregoing resolution was duly introduced, approved, and adopted by the City Council of the City of Elk Grove at a regular meeting of said Council held on February 11, 2009 by the following vote:

AYES : COUNCILMEMBERS:

Hume, Scherman, Cooper, Davis, Detrick

- NOES: COUNCILMEMBERS: None
- ABSTAIN : COUNCILMEMBERS: None
- ABSENT: COUNCILMEMBERS: None

Susan J. Blackšton, City Clerk City of Elk Grove, California